# TANGENCIES

Otis Norman Crandell Diana-Măriuca Vornicu

# Aspects of Long Distance Trade by the Precucuteni Culture

The largest category of imported lithics from the Precucuteni settlement is represented by the artefacts made of so called "Balkan flint," a raw material that originates in the Lower Danube region.

#### **Otis Norman Crandell**

Scientific researcher at the Geology Department, Babeş-Bolyai University, Cluj-Napoca.

#### Diana-Măriuca Vornicu

Scientific researcher at the Institute of Archaeology, Romanian Academy— Iaşi Branch.

### Introduction

HE OBJECTIVE of this study was to determine whether lithic artefacts or raw materials were being imported from the Lower Danube region into the Târgu Frumos settlement, in the Moldavian Plain,

The authors would like to express gratitude to Prof. Dr. NICOLAE URSULESCU (Alexandru Ioan Cuza University, Iaşi) for providing access to the artefacts (which played an important role during the doctoral studies of Dr. Vornicu). Gratitude is also owed to Prof. Dr. CORINA IONESCU (Babeş-Bolyai University, Cluj-Napoca) for providing advice and information concerning the geological raw materials.

This study was supported by funds from the Romanian Ministry of Education and Research projects PNII-ID 2241/2008 (CNCS-UEFISCDI) and PN-II-ID-PCE-2011-3-0881. D.-M. Vornicu acknowledges financial support from the Sectorial Operational Program for Human Resources Development 2007–2013, co-financed by the European Social Fund, under the project number POSDRU/88/1.5/S/47646. during the Early Chalcolithic. This is of particular interest because both zones were occupied at that time by populations with different material cultures: the settlement at Târgu Frumos-Baza Pătule (Iași county, northeastern Romania) is included in the Precucuteni III-Tripolye A area, while in the southern areas the early Gumelnita communities were spreading in the Romanian Plain and Dobruja (where some late Hamangia communities still existed). For this purpose, flint artefacts from the Târgu Frumos-Baza Pătule site were studied. Of the over 6,000 chipped stone artefacts found at this site, almost 250 items were suspected of being flint from sources at least 300 km away on the Danube terraces. The rest of the assemblage appeared to have been made predominantly from the relatively closer Moldavian flint and a small number from local or allogenous rocks. Macroscopic and petrographic analyses of artefacts and geological samples were used to help distinguish between Moldavian flint and flint from the Lower Danube as well as to help determine the origin of suspected imported artefacts. Researchers specializing in the prehistory of these regions have suggested the existence of a trade network that conveyed commodities from south to north and vice-versa at that time (regarding import and influences between the two areas, see Roman 1963, 33-49; Marinescu-Bîlcu 1972, 29-38, 1974, 1976, 347-353; Ursulescu and Boghian 2001; Pandrea and Vernescu 2005, 263–278), but until now have not demonstrated this through a petrographic analysis.

Since Moldavian flint is just as good in functional quality as flint from Dobruja, and the territory of the Precucuteni culture has numerous river bank and surface outcrops of this materials (the closest being along the Pruth River) from a purely logistical or practical point of view, the Chalcolithic inhabitants of the site would not have needed to import flint from far away in the Lower Danube area. This study was conducted to verify or deny this theory of long distance importation. Finally, artefacts were examined to determine whether imported artefacts show any differences in depositional context, or technological and typological aspects in comparison to artefacts made of much more locally available flint (i.e. Moldavian flint).

Trade has been seen in the archaeological literature as the transfer of goods or services between individuals (Alden 1982, 84), from hand to hand or from one social group to another (Earle 1982, 2). The transfer involves the individuals that trade the objects, constrained by the society and the environment in which they live. This gives both an individual as well as a social character to the trade (Earle 1982, 2). The exchanged items are not only related to subsistence necessities, but as ethnological and sociological studies have demonstrated the exchanged commodities can take the form of polite formalities, children, women, labor, religious services, ranks or amulets (Mauss 1925, 37). All these can be traded during feasts, rituals, celebrations, fairs, in moments when trade is one of the components of a more general and durable contract (Mauss 1925, 37). In most cases, the archaeological record does not allow us to interpret the more or less festive background of the exchange. Fortunately, traded commodities are easier to identify, because they constitute in the overall picture of a settlement the foreign element, different from the majority. This is also the case of the imported items from the Precucuteni settlement at Târgu Frumos—*Baza Pătule*.

## Background Archaeological Background

HE EARLY Chalcolithic settlement at Târgu Frumos—Baza Pătule has an estimated surface area of 10 ha and is situated on a high ridge on the right side of the Adâncata River (Bahlui River basin) in the Moldavian Plain (Ursulescu, Boghian, and Cotiugă 2005) (Figure 1), between the Carpathian Mountains and the Pruth River, about 50 km from each and about 15 km from the Siret River. The landscape during the Chalcolithic was very different from the current one. The Adâncata River Valley was not as deep as today, the hydrographic network was more diverse and the two ravines that delimit the site to the north and south were more pronounced (Ursulescu, Boghian, and Cotiugă 2005). The existence of large fields for agriculture and pastures alternating with forests (although large deforestation took place, the forest regenerated fast) made the site an advantageous habitat for human settlements (Ursulescu et al. 2002, 41). Unfortunately, the settlement was only partially excavated because a large part of it is covered by modern cement structures. At the time that the site was occupied, the territory of the Precucuteni culture was geographically at its largest. It extended west into the Carpathian Mountains (modern day Romania), north to the upper Dniester River basin, east almost to the Dnieper River (modern day Ukraine) and to the south almost to the northern part of the Romanian Plain. There, it bordered on the territory of the Stoicani-Aldeni-Bolgrad (S.-A.-B.) communities, which are seen in the Romanian archaeological literature either as a sub-group within the Gumelnita culture or as a mixture between Gumelnita and Precucuteni elements (see the map in Figure 1). For a review of the S.-A.-B., see Dragomir (1983), Sorokin (2000, 157–168), and Frânculeasa (2007, 7–32).

The remains at the Târgu Frumos—*Baza Pătule* site have been typologically connected to the last phase (phase III) of the Precucuteni Culture (Ursulescu and Boghian 1996). Carbon-14 data shows that the settlement began its almost

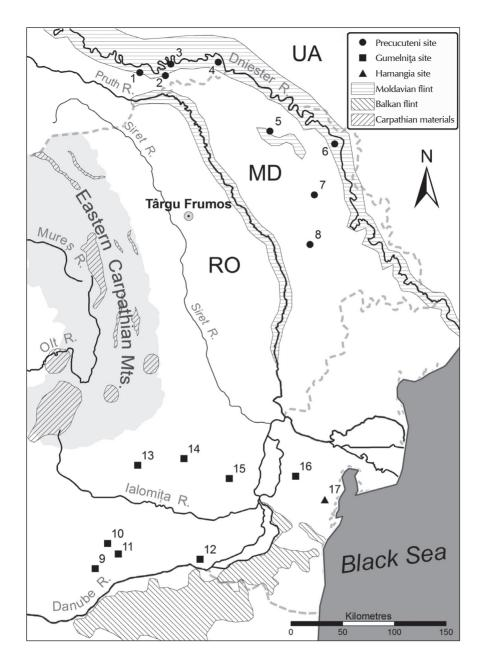


FIGURE 1. Location of the Târgu Frumos site and the territory of the Precucuteni culture at the time of its occupation (Vornicu 2011).
Abbreviations: Ro—Romania, MD—Republic of Moldova, UA—Ukraine. Sites mentioned in the text. Precucuteni sites: 1. Okopy, 2. Luka–Vrublevetskaya, 3. Lenkovci, 4. Bernashevka,
5. Alexandrovca, 6. Solonceni I, 7. Isacova, 8. Ruseştii Noi. Gumelniţa sites: 9. Stoeneşti (formerly Tangâru), 10. Măgurele, 11. Vidra, 12. Cuneşti, 13. Ghinoaica, 14. Borduşani, 15. Lişcoteanca, 16. Cârjelari. Hamangia site: 17. Baia–Goloviţa. 300 years of development around 5830±100 BP (Lv-2152: 5830±100 BP; 3830 b.c.; 4838-4584/4940-4470 BCE) (Mantu 1998, 246, no. 5; Ursulescu, Boghian, and Cotiugă 2005; Ursulescu, Boghian, and Cotiugă 2014). During the 16 excavation campaigns, between 1990 and 2005 (Ursulescu, Boghian, and Cotiugă 2005), 14 dwellings (1 below ground and 13 surface dwellings) and a ditch which partially enclosed the oldest settlement were excavated. Within the settlement, aside from the dwellings, researchers discovered areas used for flint knapping, butchering, bone and antler processing and numerous copper objects (Ursulescu, Boghian, and Cotiugă 2005). The settlement had three levels of habitation: the oldest level is represented by only a few archaeological complexes, such as the ditch of the settlement, a few pits and a dwelling. The next two levels are richer in archaeological complexes and one can observe the growth of the settlement, in space, wealth and probably also in its importance in the cultural area. Signs of the importance and status of the settlement are indicated by the numerous imported items, originating in the neighboring cultures, some of which have already been discussed by others (Ursulescu and Boghian 2001). The largest category of imported lithics from the Precucuteni settlement is represented by the artefacts made of so called "Balkan flint," a raw material that originates in the Lower Danube region.

## **Geological and Lithological Background**

HE AREA of the Târgu Frumos—*Baza Pătule* site belongs, geologically, to the Eastern European platform, with its Cenozoic sedimentary covering. The sediments are clayey marls, sands, clays, sandstones and some oolithic limestones (Saulea, Săndulescu, and Bratu 1966; Murgeanu and Mirăuță 1968). The immediate area does not contain any sources of knappable material. The nearest in this respect are outcrops in the Eastern Carpathians and minor fluvial deposits in the Siret River to the west and the Pruth River to the east.

In the Eastern Carpathians, there are numerous sources of lower quality material such as biogenic jasper, chert from limestone outcrops, siliceous shale, opal and quartzite (Popescu and Patrulius 1964; Mutihac, Chelaru, and Cîstov 1966; Ion, Antonescu, and Alexandrescu 1995). It is worth noting the Cretaceous limestones with cherts of the Flysch (Murgeanu and Mirăuță 1968).

Moldavian flint originates both in Upper Cretaceous (Cenomanian) limestones (chalky marl to be precise) with flint (a variety of chert) cropping out along the Upper Pruth River, and as flint pebbles and cobbles in the alluvial sediments of the same river (Văscăuțanu 1923, 1925; Saulea, Popescu, and Bratu 1966) (Figure 2). Outcrops of the same material can also be found at

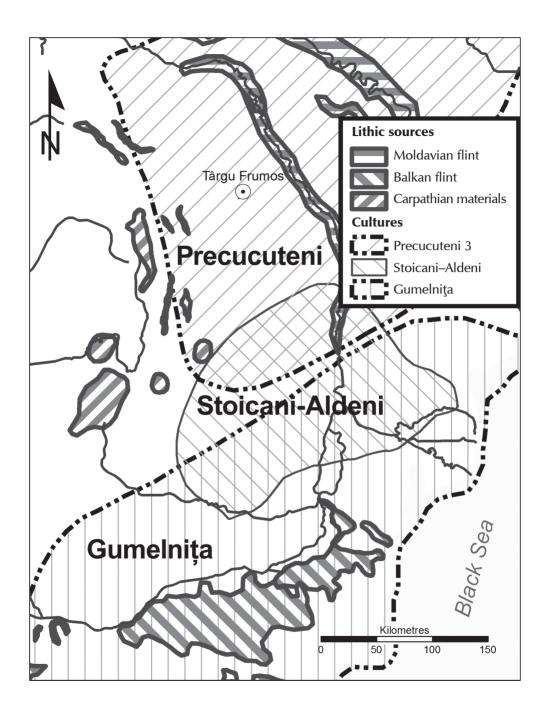


FIGURE 2. Location of rock samples used in the study, possible sources used for lithic tools and the distribution of cultures in the Chalcolithic (based on Brandabur and Patrulius 1967; Chiriac 1968a, b; Mirăuţă, Mutihac, and Brandabur 1968; Dragomir 1983).

locations across the Pruth River as far away as the Răut and Dniester Rivers (Macovei and Atanasiu 1934, 179–181; Chetraru 1995a, b; Chirica, Borziac, and Chetraru 1996). Geologists refer to this material as Miorcani type flint—the type locality being the village of Miorcani (Botoşani county, Romania) situated on the bank of the Pruth River where even today a modern flint mine still exists (Simionescu 1897; Văscăuțanu 1923; Chelărescu, Nichita, and Mihul 1961). In archaeological literature, it is referred to as "Pruth Flint," "Dniester Flint," "Prutho-Dniestrian," "Moldavian Flint," and "Volhynian Flint" (Barfield 2004; Połtowicz-Bobak 2005; Ryzhov, Stepanchuk, and Sapozhnikov 2005; Biagi and Voytek 2006; Sytnyk et al. 2007; Boghian 2009; Szakmány et al. 2011). Although this material has been referred to by all of these names, it should be noted that these names may have also been used to refer to other materials as well. To be clear, in this study all flint sampled in the Moldavian Plateau was from the Cenomanian limestone layer. In this paper it is referred to in general as Moldavian flint (or flint from Moldavia).

About 300 km to the south there are abundant sources of good quality flint, the so called "Balkan flint" (Jolkičev 2007; Nachev 2009; Biagi and Starnini 2010, 2011; Crandell 2013). Also known as "Balkanic flint" and "Honey flint," the primary sources of Balkan flint are found throughout the Drobruja region of Romania and Bulgaria and along the lower Danube River (Figure 2). Current research in Bulgaria indicates that several different materials from that region are referred to as "Balkan flint" (Gurova 2008; Nachev 2009; Biagi and Starnini 2010; Bonsall et al. 2010). The closest of these is Murfatlar flint (aka Dobruja flint, Moesian flint), which comes from the Late Cretaceous chalk formations between the Danube and the Black Sea. The type locality is the town of Murfatlar in Constanța county, Romania (Macovei and Atanasiu 1934, 203-207; Ciocârdel 1953, 157; Ciocârdel and Popovici 1954, 322; Chiriac 1957, 93, Table B; Macovei 1958, 368; Ianovici et al. 1961, 47, Table 3; Chiriac 1964, 336; Brana 1967, 421-422; Mutihac and Ionesi 1974, 99-101; Chiriac et al. 1977; Chiriac 1981, 12-22; Ionesi 1988, 112; Crandell 2013). Sources in Dobruja (i.e. the Romanian region also called Northern Dobruja) have been noted as well by archaeologists (Comsa 1975, 1976).

## **Samples and Analytical Methods**

OR THE present study, approximately 5,338 of the lithic artefacts found at the site were compared to 84 different rocks sampled in Moldavia and Dobruja (Figure 2) (Brandabur and Patrulius 1967; Chiriac 1968a, b; Mirăuță, Mutihac, and Brandabur 1968), 32 of which were thin sectioned for petrographic analysis. The macroscopic observations were followed by optical microscopy (OM) in plan polarized light, carried out on thin sections cut from each artefacts and rocks. A Nikon Eclipse E200 Pol microscope was used and images were captured with a Nikon D3100 DSLR camera. Macroscopic and microscopic observations for each geological sample and artefact were stored in a database (Crandell 2005, 2006, 2009).

## **Results and Discussions** Rock Samples—Macroscopic Analyses and Optical Microscopy

OLDAVIAN FLINT is often either a sub-opaque, light grey, sub-translucent light brownish-grey or a highly translucent dark brown (coffee colored). By the Munsell color system, the range of colors varies from 2.5Y 8.5/1 (white) to N 3/0 (very dark grey). Its color is generally a light to dark grey, and often brownish, particularly when viewed with a light source behind it. Typical colors of this material include 5Y 6/2 (light olive grey), 5Y 4/1 (dark grey) and 10YR 3/3 (dark brown) (Munsell Color 2009). Translucent samples often have whitish spots and speckles. (See Figure 3 a-c.) All types have a matt (non-shiny) surface. It breaks with a perfect conchoidal fracture, has a very smooth surface, and is relatively sharp (Alba, Gheorghiu, and Popescu 1960; Crandell 2008). Approximately 80% of the knapped assemblage found at Târgu Frumos-Baza Pătule appears to have been made from Moldavian flint. Balkan flint from Dobruja can be clearly distinguished from Moldavian flint by microscopic analysis. Both flints are almost completely composed of very fine, equigranular quartz. Other than where the quartz is mixed with calcite, Fe oxide or Fe hydroxide, both are relatively devoid of other minerals. Occasional larger quartz crystals ( $25\mu m$  being common, and up to  $50\mu m$ ) or opals appear. The difference between them is that Balkan flint samples showed a noticeably higher amount of Fe oxides and hydroxides, e.g., goethite and hematite, which causes the yellow, orange and red colors of this type of flint (Figure 4). Macroscopically this material ranges from greys to yellows and orange. Common colors include 2.5YR 5/1 (reddish grey) to 2.5YR 5/8 (red) and 2.5Y 7/2 (light grey) to 2.5Y 7/8 (vellow) and 2.5Y 5/4 (light olive brown) (Munsell Color 2009). There also appear to be slightly more spots with high calcite content. (See Figure 3 d-g.) Although Fe oxides and hydroxides were found in the Moldavian flint samples as well, pieces were very uncommon and were smaller and more spread out than those found in the Balkan flint samples (Figure 4). (For more details on Balkan flint, see Crandell 2013.) Petrographically, both of the flint




FIGURE 3. Photos of raw material samples. a) to c) Moldavian flint from the Miorcani flint mine. Balkan flint originating from d) near Ovidiu; e) near Remus Oprean; f) and g) the Murfatlar chalk quarry.

sources in this study can easily be distinguished from the other knappable lithic resources of the nearby Carpathian Mountains. As none of the suspected Balkan flint artefacts microscopically analyzed in this study appear to be from the sources in the Carpathian Mountains, these sources will only be briefly described for the purpose of comparison.

The *cherts* (from limestone instead of chalk) are the most similar to the flints but they are typically composed of larger quartz crystals of more varying sizes. In addition, the cherts often have more calcite spread throughout the material, as well as in spots of high quantity (Figure 4).

The *biogenic jaspers*, as with the Balkan flint, have a quartz component which contains a large amount of Fe oxides and hydroxides, often considerably more than Balkan flint and many of the quartz crystals are small. Aside from the higher Fe oxi-hydroxide content, they are easily distinguished from the flints in that the quartz component often takes the form of a microfibrous quartz (chalcedony) or a granular quartz with varying size, generally larger than that of the flints or cherts. The rock is crosscut by later veins composed of fibrous quartz (Figure 4).

Other materials found in the Carpathian Mountains include siliceous shale, quartzite and menilite (opal). Microscopically, all of these materials are very distinct from the flints. They contain various other minerals (often in large quantities) and fossils. They may have a highly fragmented matrix and grain size usually varies more. Although it is not very difficult to macroscopically distinguish between different categories of knappable materials it is often very difficult to distinguish between sources of the same category of material because most are




FIGURE 4. Microphotos (polarized light) of raw material samples.
a) and b) Moldavian flint from the Miorcani flint mine; c) and d) Balkan flint from near Hârşova;
e) and f) biogenic jasper (radiolarite) from Dămuc Valley (microquartzitic mass with fossil radiolaria tests and Fe-rich inhomogeneous pigmentation); g) and h) East Carpathian chert from Voievodeasa R. (mixture of microquartz and relic carbonate (calcite)).
Left side, one polarizer (1P). Right side, the same with crossed polarizers (+P).
Abbreviations: mqz for microgranular quartz, Cal for calcite, Fe for iron-rich phase, fsl for fossil, Dol for dolomite.

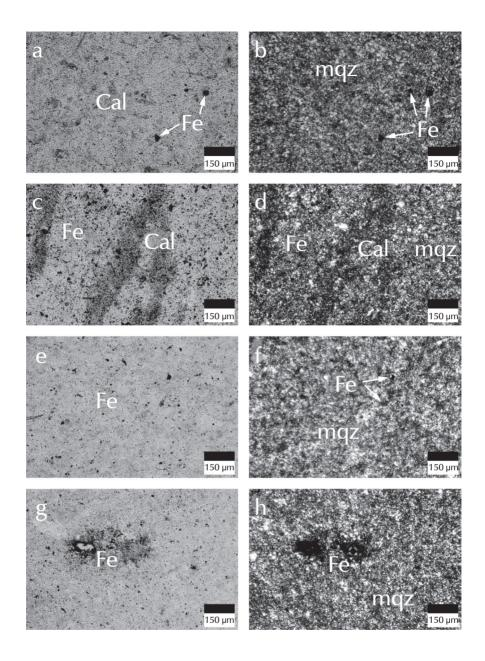


FIGURE 5. Microphotos (polarized light) of Balkan flint artefacts from Târgu Frumos—*Baza Pãtule*. a) and b) artefact number 1913 (end scraper); c) and d) artefact number 1952 (blade); e) and f) artefact number 1855 (blade); g) and h) artefact number 1904 (end scraper). All samples show homogeneous microquartzitic mass,

mixed with some calcite and occasionally locally pigmented with Fe compounds. Left side, one polarizer (1P). Right side, the same with crossed polarizers (+P). Abbreviations: mqz for microgranular quartz, Cal for calcite, Fe for iron-rich compounds. very heterogeneous materials and there are many sources available for exploitation. Many of the sources are geographically small in size.

Of the tools suspected of being made from Balkan flint, 15 were microscopically analyzed and compared with 32 thin sections of potential raw materials. The artefacts analyzed in this study have a fine grain size the same as most flint, and have a constant Fe oxide-hydroxide content consistent with that of Balkan flint (Figure 5). None of the pieces appears to be Moldavian flint and are certainly not from any raw materials available in the Carpathian Mountains.

#### **Balkan Flint Artefacts**

HE KNAPPED stone collection from Târgu Frumos is one of the largest in the Precucuteni–Tripolye A culture, along with those from Bernashevka (Zbenovič 1996) and Luka Vrublevetskaya (Bibikov 1953), comprising over 6,000 pieces (tools, blanks, debris, and cores) (Ursulescu, Boghian, and Cotiugă 2005).

As previously stated, the majority of the lithic assemblage excavated at site was macroscopically identified as having been knapped from Moldavian flint, most likely originating in the Pruth River area. In addition to this, archaeologists have found items knapped from other types of rocks which they macroscopically described as Balkan flint, quartzite, opal, jasper, obsidian and an unidentified material which some researchers have referred to as simply "Dniester flint" (Boghian and Tudose 1994, 147-159; Ursulescu, Boghian, and Cotiugă 2005, 231). That some of the flint brought from the Pruth River area was knapped inside the Târgu Frumos settlement is evidenced by the cores (46 cores, coming from all the levels), the flakes from different stages of knapping (10% of the flakes are cortical) and the debris found there. The technology used by the inhabitants of the Târgu Frumos-Baza Pătule settlement is no different from the technology used in other Precucuteni settlements. Cores for flake and for blade knapping were discovered. The blade debitage shows advanced skill. Soft percussion and indirect percussion were used and some pressure blades were produced in the settlement. The Moldavian flint blades come mainly from the advanced stages of *débitage* but cortical ones were also produced at the site. The places where some of the flint was knapped were identified along with the hammers used (Boghian and Tudose 1994, 150).

On the other hand, at Târgu Frumos no hard evidence of knapping the Balkan flint inside the settlement was discovered.

Of the approximately 6,000 knapped stone artefacts discovered at the site 5338 were examined in this study. Based on macroscopic and microscopic




FIGURE 6. Examples of Balkan flint artefacts from the Precucuteni settlement at Târgu Frumos. In this figure, the artefacts labelled 2, 3, 4 and 8 were among those which were thin sectioned (2. artefact number 1952; 3. artefact number 1855; 4. artefact number 1904; 8. artefact number 1913). The bar below each artefact is equal to 1 cm.

characteristics of Balkan flint (Comşa 1975; Gurova 2003, 2008; Nachev 2009; Crandell 2013; Crandell, Niță, and Anghelinu 2013; Crandell 2015), up to 5% of the artefacts analyzed were made from this material (see Figure 6 for examples). An initial total of 228 pieces were identified of which several have since been found to fit together as fragments of larger artefacts (the current total being 219 artefacts) (for example see the blade from Figure 6.9). It is possible that more might still be found to be in the same situation. The specific number is therefore hard to specify due to the possibility that a few more of the finds may in fact be fragments of the same artefact (although the same is likely true of the artefacts from the other materials). (It should be noted that the artefacts from the 2005 excavation were not analyzed due to logistical reasons.) The Balkan flint assemblage is composed of blank blades and retouched products (representing 7% of these particular groups of artefacts) and some small debris (less than 11 mm in length, and probably coming from the breakage and retouching of tools). Since a presentation of these artefacts was made elsewhere (Vornicu 2011), a detailed presentation will not be made here. Still, mention should be made of the fact that further research is needed for identifying whether importing lithic products from southern areas had any influence on the lithic technology of the Precucuteni communities. It was observed that the items imported into the Târgu Frumos settlement from the Lower Danube area are, in general, more robust than the lithic tools made from Moldavian flint. The Balkan flint blades (including those with their distal end transformed into endscrapers) have in 70% of the cases parallel edges and arrises (a higher percentage than those from Pruth flint) and a slight curvature of the profile. The imported lamellar products (both blanks and retouched) are mainly from the plein débitage stages but cortical (six coming from levels II and III) and crested (one) blades were also discovered.

As for the formal tools, we noticed that the same types of tools are present in both Moldavian and Balkan flint assemblages, with the exception of arrowheads. In the 5,338 analyzed pieces were identified 21 arrowheads, mainly from Moldavian flint, none from Balkan material.

The Balkan flint artefacts from Târgu Frumos are highly fragmented: less than 20% of the Balkan flint artefacts from this assemblage are intact (up to 40 artefacts). This should not come as a surprise, bearing in mind the fact that the majority of the lithic artefacts from the settlement are also fragmented.

Whether this is a behavior related to a ritualized discard of the tools, whether they were broken during usage or being broken intentionally (perhaps for a better hafting), is still an unresolved problem. Because the assemblage is very fragmented we cannot draw conclusions regarding the accurate dimensions of the Balkan flint material compared with the Moldavian flint material.

#### Artefact Distribution

The DISTRIBUTION, within the settlement, of the lithic assemblage was also examined. Although Balkan flint artefacts were discovered in all three levels of habitation, most were discovered in the last two. Almost 12% of the total supposed Balkan flint artefacts were discovered in level I (the oldest), while in the next two levels 40% (level II) and 38% (level III) of the Balkan flint was discovered. For 10% of the Balkan flint pieces the level was not determined. One can observe the fact that the import of Balkan flint at the settlement significantly increases with the transition to the second level of the settlement. During this same period both the population and the surface area of the settlement probably underwent a noticeable increase.

As far as spatial distribution is concerned, no pattern in discarding the Balkan flint products could be observed at the settlement. Tools of imported material have been found all over the site. As with artefacts of other materials, they were discarded in pits (some of them interpreted as ritual pits), near the dwellings, inside the dwellings, in the defense trench, in butchering places and everywhere else in the settlement along with the knapped lithic assemblage made of other raw materials (Vornicu 2011). There was no discriminating deposition or special treatment of the Balkan flint items.

### **Comparison with Other Sites**

s sTATED before the Balkan flint outcrops are located within the area of the Gumelniţa–Karanovo VI–Kodžadermen and late Hamangia communities. The presence in the settlement at Târgu Frumos of artefacts made from this raw material is being considered as due to imports. Balkan flint items are also part of the lithic assemblages from other Precucuteni III–Tripolye A settlements such as those at Luka–Vrublevetskaya, Solonceni I, Isacova, Alexandrovca and Ruseştii Noi (Figure 1), where they appear only in the form of products which are already knapped and not cores (Sorokin 2000, 157–168). Thus, for the moment, a pattern can be observed: only blanks and retouched products were imported by the Precucuteni III–Tripolye A communities from southern communities which had access to the sources.

Due to a lack of much archaeological research on this topic regarding the Precucuteni-Cucuteni culture, assemblages from only a few settlements west of the Pruth have been studied with the intention of sourcing the lithic assemblages. In recent years, assemblages from several Precucuteni-Cucuteni sites in the region have been shown to contain artefacts made from Balkan flint. Whether or not they were produced by members of the Gumelniţa culture (rather than at the sites where they were found) has yet to be determined. At Săcăluşeşti—*Dealul Valea Seacă* and Topoliţa—*La Ilioi*, both in Neamţ county, 2–3% of flint artefacts appear to have been made of Balkan flint (or about 1–2% of all knapped artefacts) (Crandell 2012). Studies by the same author found that similar sites in the area also had Balkan flint artefacts in varying amounts (unpublished reports by O. N. Crandell). Balkan flint has also been found at Palaeolithic sites in the general area, although in very low quantities (Crandell, Niță, and Anghelinu 2013).

Along with the Balkan flint other elements of material culture specific to the southern communities were discovered in Precucuteni III–Tripolye A sites. The influences of the Hamangia culture have been seen in the pottery and statuettes from the Târpeşti settlement (Marinescu-Bîlcu 1968, 410), while at the Hamangia III sites of Mangalia (Berciu 1966, 34), Limanu, Ceamurlia de Jos and Golovița–Baia (Marinescu-Bîlcu 1972, 29–38) (see Figure 1) many vessels with northern influences were discovered, a fact that led S. Marinescu-Bîlcu to even propose an ethnic Precucuteni presence in the Hamangia area (Marinescu-Bîlcu 1972, 34).

Ceramics that are characteristic of the Precucuteni III area have been discovered in the Gumelnita A sites of Vidra (Rosetti 1934), Tangâru (Stoenești) (Berciu 1961), Medgidia, Măgurele (Roman 1963), Cunești and Bordușani (Bem 2001, 44). Gumelnita influences have been observed for some sherds and statuettes discovered in the Precucuteni-Tripolye A settlements of Traian-Dealul Fântânilor (Dumitrescu 1955), Târpești (Marinescu-Bîlcu 1981), Alexandrovca, Bernovo (Zbenovič 1989, 140), Târgu Frumos (Ursulescu and Boghian 2001) (see Figure 1) etc. While in the case of the clay objects it is hard to state whether the elements that moved from south to north and vice-versa were due to imports or to influences, for the objects made of other raw materials (e.g., stone) it is very clear that they originated in southern areas and were brought as imports into this region to the north. Examples of such imports include Balkan flint items, Spondylus Gaederopus bracelets (for example, see Vornicu 2013) and copper objects. According to the results of spectral analyses of copper objects from the Precucuteni cultural area, their raw material originated from the present day territory of Bulgaria which, during the Chalcolithic, was occupied by Gumelnita-Karanovo VI-Kodžadermen communities (Chernykh 1978, 59).

When discussing the relationships between the Precucuteni area and the communities from the lower Danube (particularly the early Gumelnița communities) one must consider them also in light of the existence of the Stoicani–Aldeni–Bolgrad culture (Sorokin 2000; Vornicu 2011). As the S.–A.–B. communities occupy a border territory between those of the Precucuteni and Gumelnița communities it has been stated before that they must have played an important

role in the circulation of commodities (Sorokin 2000, 159). The S.–A.–B. communities, which are considered to be a mixture between the Precucuteni-Cucuteni and Gumelniţa cultures (Dragomir 1983), do not have many Precucuteni elements in their early stages, Gumelniţa elements being the majority (Sorokin 2000, 165). The lithic assemblages of the S.–A.–B. settlements contain flint brought from both the Pruth River and from the Lower Danube (Bejlekči 1978, 88–89; Dragomir 1983, 40). For the S.–A.–B. communities from the south of nowadays Republic of Moldova a 68% of the lithic assemblage is considered being of Balkan flint (Sorokin 2000, 163), but for the same cultural communities from the right part of the Pruth River we found no published percentages. There is definitely a need for future research involving the analysis of early S.– A.–B. lithic assemblages, both petrographic and typological in order to compare the results with Precucuteni and Gumelniţa lithic assemblages.

## Conclusions

HROUGH A petrographic analysis of lithic artefacts, we have demonstrated that the commodities traded in the Early Chalcolithic also included flint artefacts. Specifically, we refer to Balkan flint items that originated in the Lower Danube area and were imported into the settlement at Târgu Frumos, in the Moldavian Plain, over a long distance of about 300–400 km.

In the early 1980s, Earle (1982, 3–4) suggested at least three important aspects of exchange that must be defined in every single case: (*a*) sourcing the commodities of exchange; (*b*) describing the spatial patterning of the commodities; and (*c*) reconstructing the organization of the prehistoric exchange.

For sourcing the commodities of the exchange, macroscopic and microscopic analyses as well as the field observations show that a portion of the lithic artefacts at this Precucuteni settlement came from the Lower Danube area, from outside the cultural area in which they were finally deposited. The trade routes of this commodity crossed an area which comprises different cultures from the Early Chalcolithic.

The Balkan flint artefacts were likely knapped by the Gumelniţa communities, and were traded to Precucuteni communities like those at Târgu Frumos, Luka–Vrublevetskaya, Solonceni I, Isacova, Alexandrovca, Ruseştii Noi and probably many others. The distance over which these items were traded varies from ca. 250 km (e.g. at Ruseştii Noi) to over 400 km (to the settlements along the Dniester such as Luka–Vrublevetskaya).

The distance that these tools travelled plus the time, the different cultural landscapes, the energy and knowledge required for them to arrive at the settlements support the idea that occupational specialization had already occurred by this point in time. This occupational specialization related to raw material acquisition and distribution may have taken different forms. One possibility of how the tools arrived in the settlement is through travelling merchants. Members of the Gumelnita culture living near to sources likely acquired locally available flint and knapped them into tools. They may have then traded them for other goods via a merchant. The merchants may have travelled to another region where the material was rarer and traded it for something else that was locally available. Another possibility may have been a series of traders. Raw materials may have been traded between a series of settlements via a series of traders or merchants. Yet another possibility is the existence of regional market places or seasonal fairs. In this case merchants may have only travelled half of the distance to export the flint from the Lower Danube area while people from settlements further north would have also travelled to the markets to trade for their settlements. In this case, one would expect to see some settlements in the border area that have artefacts and possibly even cultural practices from both cultures. This may be connected to the role Stoicani-Aldeni-Bolgrad communities played in this trade, their settlements being located between the Gumelnita and Precucuteni areas. In any of these examples, the person moving the materials would have to take time from their regular self-sustaining work in order to import or export materials. Therefore the benefits of doing this specialized work must have outweighed the loss incurred by neglecting their regular work.

Import in this proportion indicates that this non-local material was well known to the local people and that a demand for it existed. If people were not travelling to the sources themselves to get materials, then it is likely that long distance trade routes were in existence at this time. This also suggests regular contact and interaction with neighboring cultures. As economics is an aspect of culture, if these cultures were interacting economically then this type of discovery requires researchers to reconsider the current definitions of the cultures of that time period and what separates them.

Judging from the high percentage of the imported tools (up to 5%) and the disposal of the imported items at the Târgu Frumos site, it is believed that the imported materials and tools were not necessarily regarded as prestige goods, as sometimes is the case with imported artefacts. They were rather widely available and accessible to everyone in the settlement. Thus this trade in lithic artefacts may be the result of the two dimensions of exchange: a *quid pro quo* dimension implying economic necessities or opportunities, as well as the symbolic dimensions of the exchange, i.e. a way through which relations are built and reinforced.

#### References

- Alba, C. N., C. Gheorghiu, and I. Popescu. 1960. "Depozitele sedimentare de la Rădăuți-Prut." Comunicări de Geologie-Geografie 1 (1957–1959): 9–23.
- Alden, J. 1982. "Marketplace exchange as individual distribution: An Iranian example." In *Contexts for prehistoric exchange*, eds. Jonathan E. Ericson and Timothy K. Earle, 83–101. New York–London: Academic Press.
- Barfield, Lawrence. 2004. "Lithics, culture and ethnic identity." *Lithics: Journal of the Lithic Studies Society* 25: 65–77.
- Bejlekči, Viktor Stefanovič. 1978. Ранний энеолит низовьев Прута и Дуная (Гумельницкие поселения Вулканешты II и Лопацика в южной части Молдавской сср) [The Early Chalcolithic on the Lower Pruth and the Danube (The Gumelniţa settlements of Vulcăneşti and Lopaţica II in the southern part of the Moldavian SSR)]. Kishinev: Штиинца [Science].
- Bem, Cătălin. 2001. "Noi propuneri pentru o schiță cronologică a eneoliticului românesc." *Pontica* 33–34 (2000–2001): 25–121.
- Berciu, Dumitru. 1961. Contribuții la problemele neoliticului în Romînia în lumina noilor cercetări. Bucharest: Ed. Academiei Republicii Populare Romîne.
- ——. 1966. Cultura Hamangia: noi contribuții. Vol. 1. Bucharest: Ed. Academiei Republicii Socialiste România.
- Biagi, Paolo, and Barbara Ann Voytek. 2006. "Excavations at Peştera Ungurească (Caprelor) (Cheile Turzii, Petreştii de Jos, Transylvania) 2003–2004: A preliminary report on the chipped stone assemblages from the Chalcolithic Toarte Pastilate (Bodrogkeresztur) layers." Analele Banatului, n.s., Arheologie–Istorie 14 (1): 177–202.
- Biagi, Paolo, and Elisabetta Starnini. 2010. "A source in Bulgaria for Early Neolithic 'Balkan flint." *Antiquity* + 84 (325), http://www.antiquity.ac.uk/projgall/biagi325/.
- 2011. "First discovery of Balkan flint sources and workshops along the course of the Danube river in Bulgaria." In *Panonski prapovijesni osviti: Zbornik radova posvećenih Korneliji Minichreiter uz 65. obljetnicu života*, ed. Marko Dizdar, 69–81. Zagreb: Institu za Arheologiju.
- Bibikov, Sergei Nikolaevich. 1953. "Раннетрипольское поселение Лука-Врублевецкая на Днестре: К истории ранних земледел.-скотовод. племен на юго-востоке Европы" [The Early Tripolye settlement at Luka Vrublevetskaya on the Dniester: On the history of early farmer-herder tribes in south-east Europe], *Материалы и* Исследования по Археологии СССР [Materials and Research on the Archeology of the USSR]. Moscow: Издательство Академии Наук СССР [USSR Academy of Sciences Publisher].
- Boghian, Dumitru D. 2009. "Din nou despre unele surse de materie primă pentru confecționarea utilajului litic al comunităților complexului cultural Precucuteni-Cucuteni." *Suceava—Anuarul Complexului Muzeal Bucovina* 34–36: 117–146.
- Boghian, Dumitru D., and Senica Tudose. 1994. "Considerații preliminare asupra utilajului litic din așezarea precucuteniană de la Târgu Frumos." Arheologia Moldorei 17: 147–159.

- Bonsall, Clive, Maria Gurova, Chris Hayward, Chavdar I. Nachev, and Nicholas J. G. Pearce. 2010. "Characterization of 'Balkan flint' artefacts from Bulgaria and the Iron Gates using LA-ICP-MS and EPMA." Интердисциплинарни изследвания [Interdisciplinary Studies] 22–23: 9–18.
- Brana, Viorel. 1967. Zăcăminte nemetalifere din România. Bucharest: Ed. Tehnică.
- Brandabur, T., and D. Patrulius. 1967. 45 Călărași Sheet. In *Geological Map of Romania*. Bucharest: Romanian Geological Institute.
- Chelărescu, Alexandru, Orest Nichita, and A. Mihul. 1961. "Zăcămîntul de nisip alb de la Miorcani-Hudești, sursă de materie primă pentru sticlă fină." *Studii și cercetări științifice (Fizică și științe tehnice)* 12 (1): 67–77.
- Chernykh, E.N. 1978. "Металлургические провинции и периодизация эпохи раннего металла на территории ссср" [Metallurgical provinces and the periodization of the early metal within the territory of the USSR]. *Советская археология* [Soviet Archaeology] 4: 53–82.
- Chetraru, Nicolae. 1995a. "Bobulești VI—O stațiune de la începutul paleoliticului superior în Moldova." *Anuarul Muzeului Național de Istorie a Moldovei* 2: 138–172.
- —. 1995b. "Contribuții la cunoașterea paleoliticului inferior în Moldova." *Anuarul Muzeului Național de Istorie a Moldovei* 2: 93–138.
- Chiriac, Mircea. 1957. "Contributions à l'étude de la faune des échinides Crétacés de la Dobrogea du Sud." *Revue de Géologie et de Géographie, Académie de la République Populaire Roumaine* 1: 61–95, pl. 1–13.
- -----. 1964. "Asupra unor iviri de turonian la E de Medgidia." *Studii și cercetări de geolo*gie, geofizică, geografie, Secția Geologie 9 (2): 329–339.
- ——. 1968a. 46 Constanţa Sheet. In *Geological Map of Romania*. Bucharest: Romanian Geological Institute.
- ——. 1968b. 50 Mangalia Sheet. In *Geological Map of Romania*. Bucharest: Romanian Geological Institute.
- -----. 1981. Amoniți cretacici din Dobrogea de Sud: Studiu biostratigrafic. Bucharest: Ed. Academiei Republicii Socialiste Romania.
- Chiriac, Mircea, A. Bărbulescu, Th. Neagu, and O. Dragastan. 1977. "La Dobrogea centrale et du sud pendant le Jurassique et le Crétacé." *Revue Roumaine de Géologie, Géophysique et Géographie—Série de Géologie* 21: 145–153.
- Chirica, Vasile, Ilie A. Borziac, and Nicolae A. Chetraru. 1996. Gisements du paléolithique supérieur ancien entre le Dniestr et la Tissa. Iași: Helios.
- Ciocârdel, R. 1953. "Geologia regiunii Andreiașul (Putna): Contribuțiuni la cunoașterea geologiei Dobrogei Centrale." *Dări de seamă ale ședințelor. Comitetul Geologic* 37 (1949–1950): 153–161.
- Ciocârdel, R., and M. Popovici. 1954. "Date privind sursele de apă de la Caragea Dermen (regiunea Constanța)." Dări de seamă ale ședințelor. Comitetul Geologic 38 (1950–1951): 321–324.
- Comșa, Eugen. 1975. "Le silex de type 'Balkanique'." Peuce 4: 5-19.
- -----. 1976. "Les matières premières en usage chez les hommes néolithiques de l'actuel territoire roumain." *Acta Archaeologica Carpathica* 16: 239–249.

- Crandell, Otis Norman. 2005. "Macroscopic analysis and characterisation of chert for provenance purposes." *Sargetia: Acta Musei Devensis* 33: 137–153.
- 2006. "Macroscopic and microscopic analysis of chert: A proposal for standardisation of methodology and terminology." *Buletinul cercurilor ştiinţifice studenţeşti* 12: 7–30.
- —. 2008. "Regarding the procurement of lithic materials at the Neolithic site at Limba (Alba county, Romania): Sources of local and imported materials." In *Geoarchaeology and Archaeomineralogy: Proceedings of the International Conference, 29–30 October 2008 Sofia*, eds. R. I. Kostov, B. Gaydarska, and Maria Gurova, 36–45. Sofia: St. Ivan Rilski.
- 2009. "Romanian Lithotheque Project: Knappable stone resources in the Mureş Valley, Romania." Studia UBB, Geologia Special Issue, маедs—16: 79–80.
- 2012. "Petrographic evidence of intercultural trade during the Chalcolithic: Examples from Neamţ county, Romania." In *Depresiunea Neamţ: Contribuţii arheologice*, ed. Vasile Diaconu, 147–158. Piatra-Neamţ: Constantin Matasă.
- 2013. "The provenance of Neolithic and Chalcolithic stone tools from sites in Teleorman county, Romania." Buletinul Muzeului Județean Teleorman, Seria Arheologie 5: 1–19.
- 2015 (in press). "Revisiting the question of Balkan Flint in southern Romania: Some observations on artefacts and geological sources." In *Balkan Flint in sE European Prehistory*, ed. Clive Bonsall. Oxford: Archaeopress.
- Crandell, Otis Norman, Loredana Niță, and Mircea Anghelinu. 2013. "Long-Distance Imported Lithic Raw Materials at the Upper Palaeolithic Sites of the Bistrița Valley (Carpathian Mts.), Eastern Romania." *Lithics* 34: 30–42.
- Dragomir, Ion T. 1983. Eneoliticul din sud-estul României: aspectul cultural Stoicani-Aldeni. Bucharest: Ed. Academiei Republicii Socialiste România.
- Dumitrescu, Hortensia. 1955. "Şantierul arheologic Traian (1954)." Studii şi cercetări de istorie veche 6 (3–4): 459–486.
- Earle, Timothy K. 1982. "Prehistoric economics and the archaeology of exchange." In *Contexts for Prehistoric Exchange*, eds. Jonathon E. Ericson and Timothy K. Earle, 1–11. New York–London: Academic Press.
- Frânculeasa, Alin. 2007. "Aspectul cultural Stoicani–Aldeni, repere de cronologie relativă." *Peuce*, n.s., 5: 7–32.
- Gurova, Maria. 2003. "Matières premières et tracéologie: Trajectoires implicites." In *The Humanized Mineral World: Towards social and symbolic evaluation of prehistoric technologies in South Eastern Europe*, eds. Tsoni Tsonev and E. Montagnari Kokelj, 59–65. Liège: Université de Liège, Service de Préhistoire.
- ——. 2008. "Towards an understanding of Early Neolithic populations: a flint perspective from Bulgaria." *Documenta Praehistorica* 35: 111–129.
- Ianovici, Virgil, Dan Giuşcă, Vasile Mutihac, Orest Mirăuță, and Mircea Chiriac. 1961. *Privire generală asupra geologiei Dobrogei: Ghidul excursiilor, D.* Bucharest: Asociația Geologică Carpato-Balcanică.
- Ion, Jana, Emanuel Antonescu, and Grigore Alexandrescu. 1995. "Contributions to the stratigraphy of the Upper Cretaceous and Paleocene in the northern part of the Tarcă Nappe (East Carpathians)." *Romanian Journal of Stratigraphy* 76 (4): 25–59.

- Ionesi, Liviu. 1988. Geologia României: Unități de platformă și orogenul nord-dobrogean. Iași: Universitatea Al. I. Cuza.
- Jolkičev, N. 2007. "The Cretaceous/Paleogene boundary in the Eastern Fore Balkan (Luda Kamchya Defile—locality of Chudnite Steni)." *Review of the Bulgarian Geological Society* 68 (1–3): 41–45.
- Macovei, Gheorghe. 1958. Geologie stratigrafică cu privire specială la teritoriul României. Bucharest: Ed. Tehnică.
- Macovei, Gheorghe, and Ion Atanasiu. 1934. "L'évolution géologique de la Roumanie: Crétacé." *Anuarul Institutului Geologic din România* 16 (1931): 63–280.
- Mantu, Cornelia-Magda. 1998. Cultura Cucuteni: Evoluție, cronologie, legături. Piatra-Neamț: Muzeul de Istorie Piatra-Neamț.
- Marinescu-Bîlcu, Silvia. 1968. "Unele probleme ale neoliticului moldovenesc în lumina săpăturilor de la Târpești." *Studii și cercetări de istorie veche* 19 (3): 395–422.
- ——. 1972. "Asupra unor aspecte ale raporturilor dintre culturile Precucuteni şi Hamangia." Pontica 5: 29–38.
- ——. 1974. Cultura Precucuteni pe teritoriul României. Bucharest: Ed. Academiei Republicii Socialiste România.
- ——. 1976. "Relațiile între culturile Precucuteni şi Boian-Gumelnița." Studii și cercetări de istorie veche și arheologie 27 (3): 347–353.
- —. 1981. *Tirpeşti: From prehistory to history in eastern Romania*. Transl. Georgeta Bolomey. Oxford: British Archaeological Reports.
- Mauss, Marcel. 1925. "Essai sur le Don: Forme et raison de l'échange dans les sociétés archaïques." *Année Sociologique*, 2<sup>nd</sup> ser., 1 (1923–1924): 30–185.
- Mirăuță, Orest, Vasile Mutihac, and T. Brandabur. 1968. 38 Tulcea Sheet. In *Geological Map of Romania*. Bucharest: Romanian Geological Institute.
- Munsell Color. 2009. *Munsell soil-color charts*. Grand Rapids, Michigan: Munsell Color, X-Rite.
- Murgeanu, G., and Orest Mirăuță. 1968. 13 Piatra-Neamţ Sheet. In *Geological Map of Romania*. Bucharest: Romanian Geological Institute.
- Mutihac, Vasile, and Liviu Ionesi. 1974. Geologia României. Bucharest: Ed. Tehnică.
- Mutihac, Vasile, V. Chelaru, and Eugenia Cîstov. 1966. "Date noi asupra Triasicului din Rarău." Analele Științifice ale Universității "Al. I. Cuza" (serie nouă). Secțiunea 2 (Științe naturale), Geologie-Geografie 12: 69–74.
- Nachev, Chavdar I. 2009. "Flint raw materials in Bulgaria." In *The First Neolithic Sites in Central/South-East European Transect*. Vol. 1, *Early Neolithic Sites on the Territory of Bulgaria*, eds. I. Gatsov and Y. Boyadzhiev, 57–58. Oxford: Archaeopress.
- Pandrea, Stănică, and Mirela Vernescu. 2005. "Câteva observații referitoare la raporturile dintre cultura Gumelnița și cultura Precucuteni." In *In Honorem Silvia Marinescu-Bilcu—70 ani*, ed. Marian Neagu, 263–278. Călărași: Muzeul Dunării de Jos.
- Połtowicz-Bobak, Marta. 2005. "The Magdalenian period in Poland and neighbouring areas." Archaeologia Baltica 7: 21–28.
- Popescu, Gr., and D. Patrulius. 1964. "Stratigrafia Cretacicului și a klippelor exotice din Rarău (Carpații Orientali)." *Anuarul Comitetului Geologic* 34 (2): 73–118.

- Roman, Petre I. 1963. "Ceramica precucuteniană din aria culturilor Boian-Gumelnița și semnificația ei." *Studii și cercetări de istorie veche* 14 (1): 33–49.
- Rosetti, Dinu V. 1934. "Săpăturile de la Vidra: Raport preliminar." In Descoperiri paleolitice în preajma Bucureștilor: Săpăturile de la Vidra: Raport preliminar, ed. Dinu V. Rosetti, 6–59. Bucharest: Institutul de Arte Grafice Bucovina.
- Ryzhov, Sergej, Vadim Stepanchuk, and Igor Sapozhnikov. 2005. "Raw material provenance in the Palaeolithic of Ukraine: state of problem, current approaches and first results." *Archeometriai Műhely* 2005 (4): 17–25.
- Saulea, E., I. Popescu, and E. Bratu. 1966. 1 Darabani Sheet. In *Geological Map of Romania*. Bucharest: Romanian Geological Institute.
- Saulea, E., J. Săndulescu, and E. Bratu. 1966. 14 Iași Sheet. In *Geological Map of Romania*. Bucharest: Geological Institute.
- Simionescu, Ion Th. 1897. "Creta Superioară și calcarele cu Lithothamnium pe malul Prutului." *Archiva Societății de Științe Iași* 8.
- Sorokin, Victor I. 2000. "Les rapports entre les civilisations Precucuteni/Tripolye A et Bolgrad-Aldeni." *Studia Antiqua et Archaeologica* 7: 157–168.
- Sytnyk, Olexandr, Larysa Koulakovskaya, Vitaliy Usik, Jean-Michele Geneste, Lilian Meignen, Andriy Bohuts'ky, and Paul Haesaerts. 2007. "Молодове V. Дослідження мустьєрських поселень у 1998–1999 роках" [Molodove V. Researches of Mousterian sites in 1998–1999]. In *Mamepianu i дослідження з археології Прикарпаття i Волині* [Materials and studies on the archeology of the Sub-Carpathian and Volhynian area], eds. Iaroslav Isaievych, Volodymyr Baran, Leonid Matskevyj, and Olexandr Sytnyk, 136–179. Lviv: Ivan Krypiakevych Institute of Ukrainian Studies of the National Academy of Sciences of Ukraine.
- Szakmány, György, Elisabetta Starnini, F. Horváth, and B. Bradák. 2011. "Investigating trade and exchange patterns in prehistory: Preliminary results of the archaeometric analyses of stone artefacts from Tell Gorzsa (South-East Hungary)." In Proceedings of the 37<sup>th</sup> International Symposium on Archaeometry, 13<sup>th</sup>-16<sup>th</sup> May 2008, Siena, Italy, ed. Isabella Turbanti-Memmi, 311–319. Heidelberg: Springer.
- Ursulescu, Nicolae, and Dumitru D. Boghian. 1996. "Principalele rezultate ale cercetărilor arheologice din așezarea precucuteniană de la Târgu Frumos (jud. Iași) (I)." *Codrul Cosminului*, n.s., 2 (12): 38–72.
- Ursulescu, Nicolae, and Dumitru D. Boghian. 2001. "Influences méridionales dans la phase finale de la civilisation Précucuteni." *Codrul Cosminului*, n.s., 6–7 (2000–2001): 11–20.
- Ursulescu, Nicolae, Dumitru D. Boghian, Sergiu Haimovici, Vasile Cotiugă, and Anca Coroliuc. 2002. "Cercetări interdisciplinare în așezarea precucuteniană de la Târgu Frumos (jud. Iași): Aportul arheozoologiei." *Acta Terrae Septemcastrensis* 1: 29–54.
- Ursulescu, Nicolae, Dumitru D. Boghian, and Vasile Cotiugă. 2005. "Problèmes de la culture Précucuteni à la lumière des recherches de Târgu Frumos (dép. de Iaşi)." In Scripta praehistorica: Miscellanea in honorem nonagenarii magistri Mircea Petrescu-Dîmbovița oblata, eds. V. Spinei, Cornelia Magda Lazarovici, and D. Monah, 217–260. Iaşi: Trinitas.

- Ursulescu, Nicolae, Dumitru Boghian, and Vasile Cotiugă. 2014. "Contributions to the knowledge of the anthropomorphic plastic art of the Precucuteni culture: The representations from the settlement of Târgu Frumos." In *Anthropomorphism and symbolic behaviour in the Neolithic and Copper Age communities of South-Eastern Europe*, eds. C.-E. Ursu and S. Terna, 377–414. Suceava: Karl A. Romstorfer.
- Văscăuțanu, Theodor. 1923. "Asupra cretaceului superior din Nordul Basarabiei." Analele Academiei Române, Memoriile Secțiunii Științifice (Seria 3) 1: 287–299.
- —. 1925. "Asupra formațiunilor mediterane din nordul Basarabiei." Analele Academiei României, Memoriile Secțiunii Științifice (Seria 3) 3 (Mem. 6): 239–256.
- Vornicu, Andreea. 2013. "Industria materiilor dure animale în cultura Precucuteni: Studiu de caz: artefactele din așezările de la Isaiia și Târgu Frumos." Doctoral thesis, Alexandru Ioan Cuza University, Iași.
- Vornicu, Diana-Măriuca. 2011. "Relații între cultura Precucuteni și aspectul cultural Stoicani–Aldeni reflectate în utilajul litic din așezarea de la Târgu Frumos." *Acta Musei Tutovensis* 6: 7–15.
- Zbenovič, Vladimir Getselevich. 1989. Ранний этап трипольской культуры на территории Украины [The early stages of the Tripolye culture in the territory of Ukraine]. Kyiv: Naukova Dumka.
- -----. 1996. Siedlungen der frühen Tripol'e-Kultur zwischen Dnestr und Südlichem Bug. Espelkamp: Marie Leidorf.

#### Abstract

Aspects of Long Distance Trade by the Precucuteni Culture

The objective of this study was to determine whether lithic artefacts were long distance trade commodities between different cultural areas, in the Early Chalcolithic of the Moldavian Plain. Some of the lithic artefacts discovered in Precucuteni settlements are believed to be made from Balkan flint whose sources are hundreds of kilometers away in the Lower Danube area, inhabited at that time by the Gumelnita communities. The lithic assemblage from the Târgu Frumos—*Baza Pătule* site (Romania) was studied to help determine whether or not this was the case. Macroscopic and petrographic analyses of artefacts and geological samples were used to distinguish Balkan flint from local flint and other knappable materials and to determine that approximately 5% of the lithics were imported in the form of blanks and finished products. The depositional context of the Balkan flint tools shows no differences from that of the other tools.

#### **Keywords**

trade, Balkan flint, Chalcolithic, Precucuteni culture, Gumelnița culture, Moldavian Plain